


LOCATION

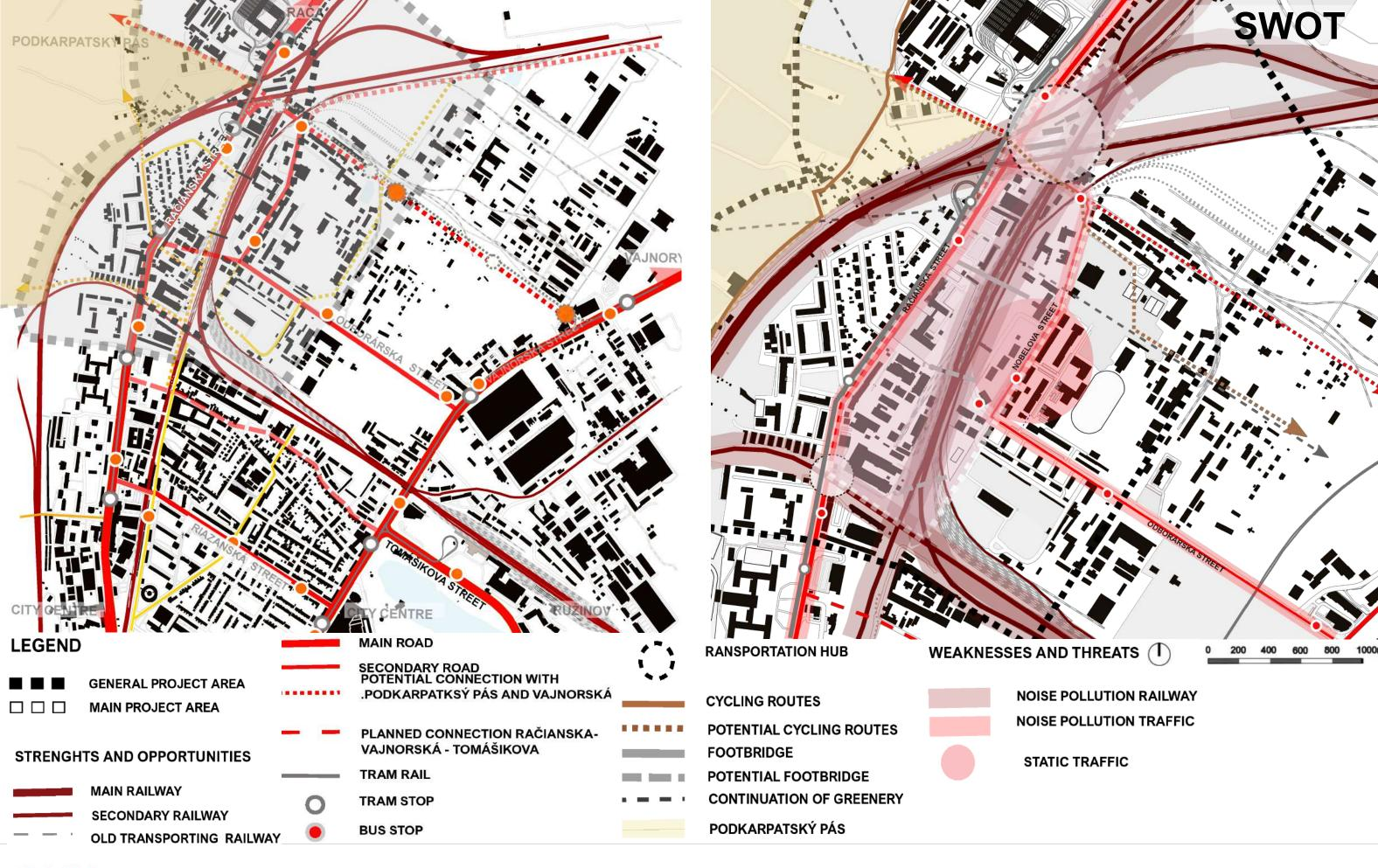




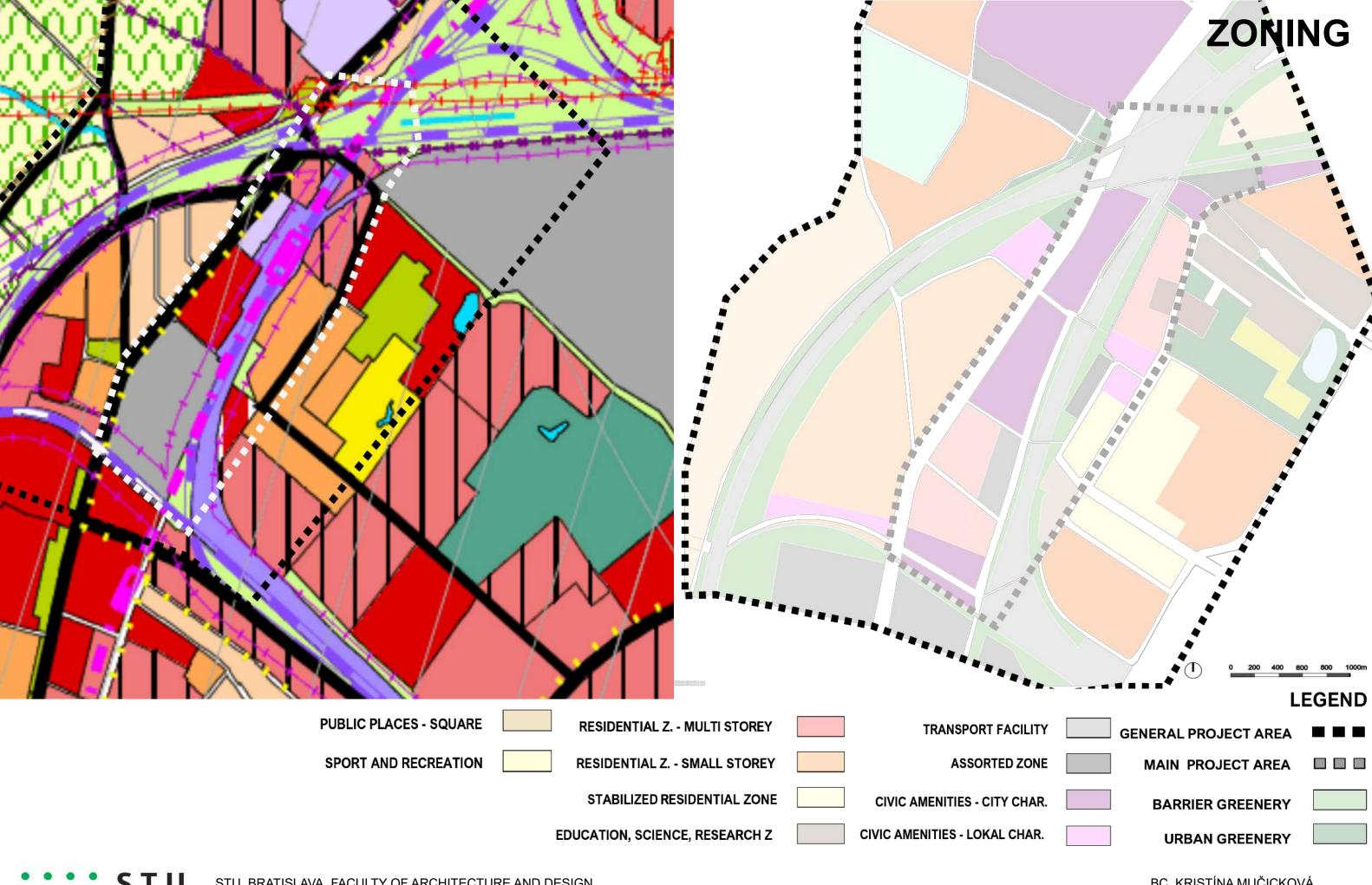




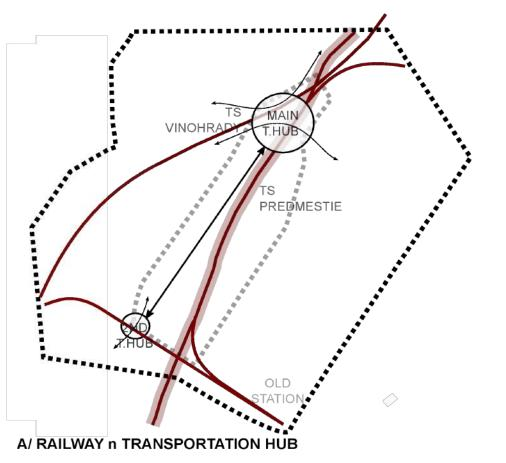


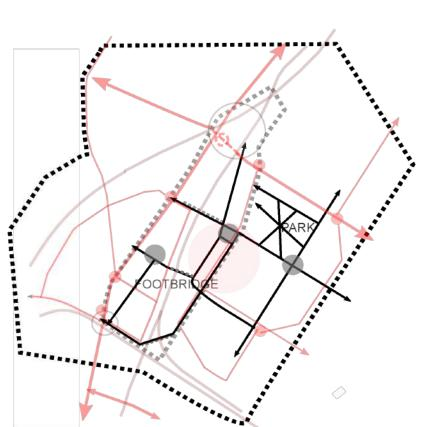




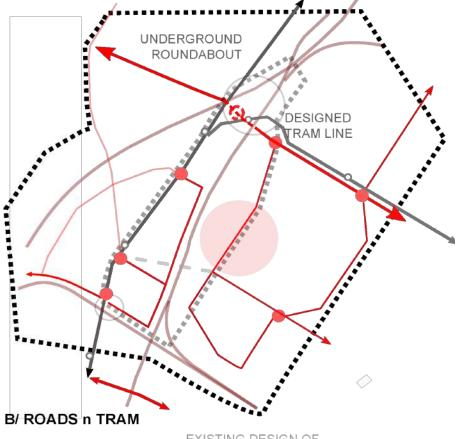




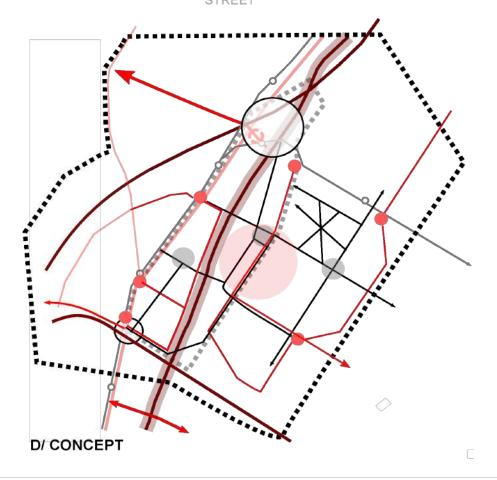


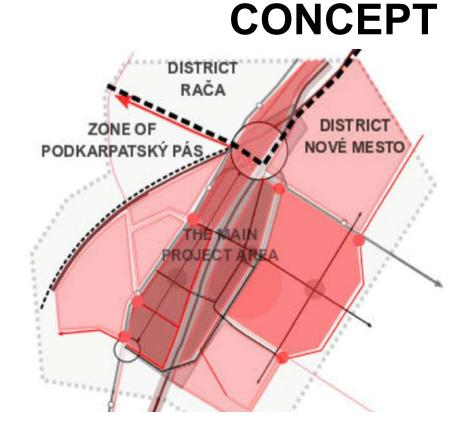


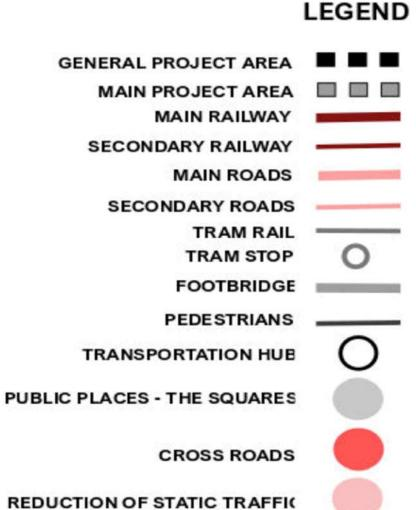
C/ PEDESTRIANS n PUBLIC PLACES



EXISTING DESIGN OF COROSS CONNECTION RAČIANSKA - VAJNORSKÁ STREET

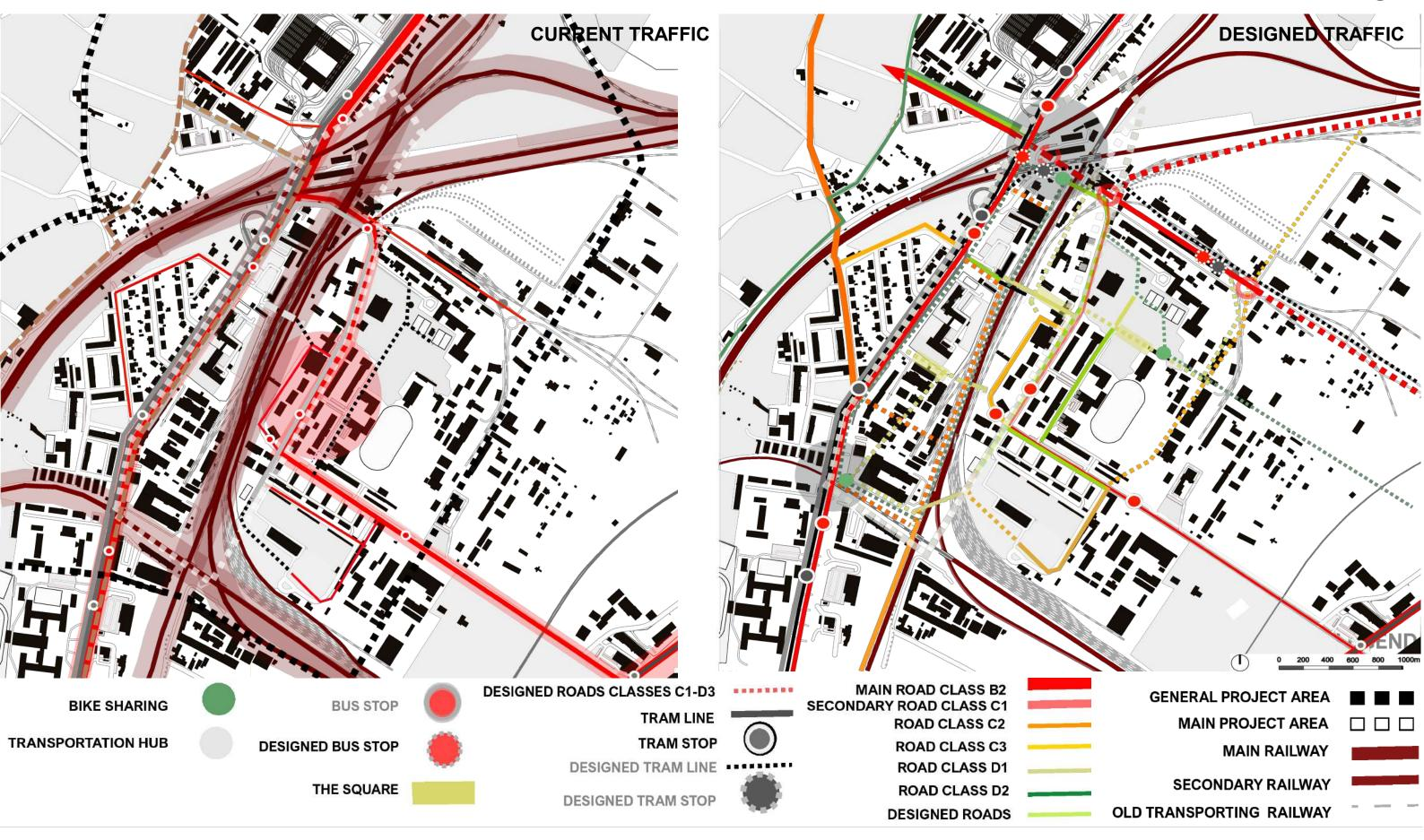




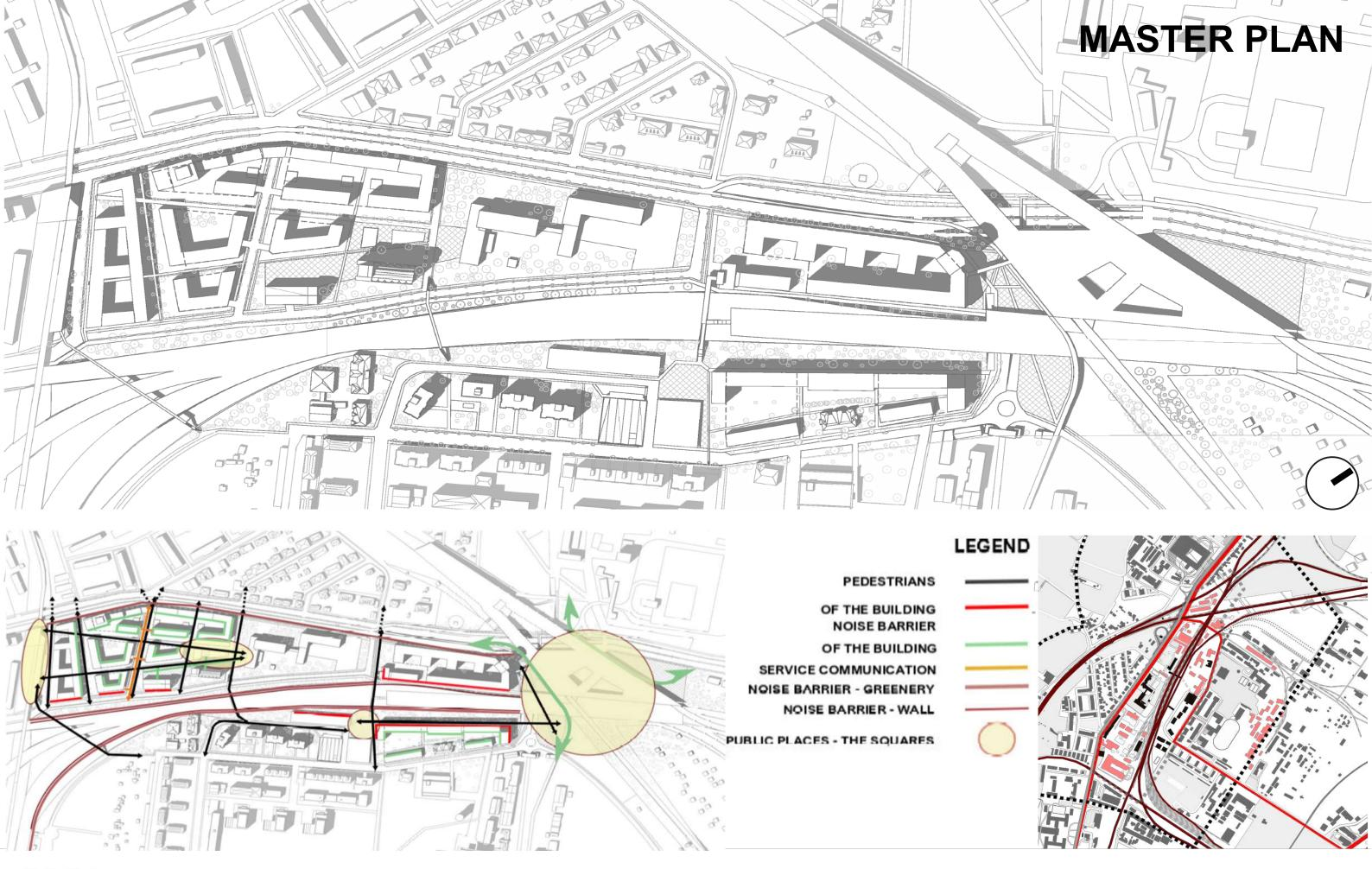




TRAFFIC

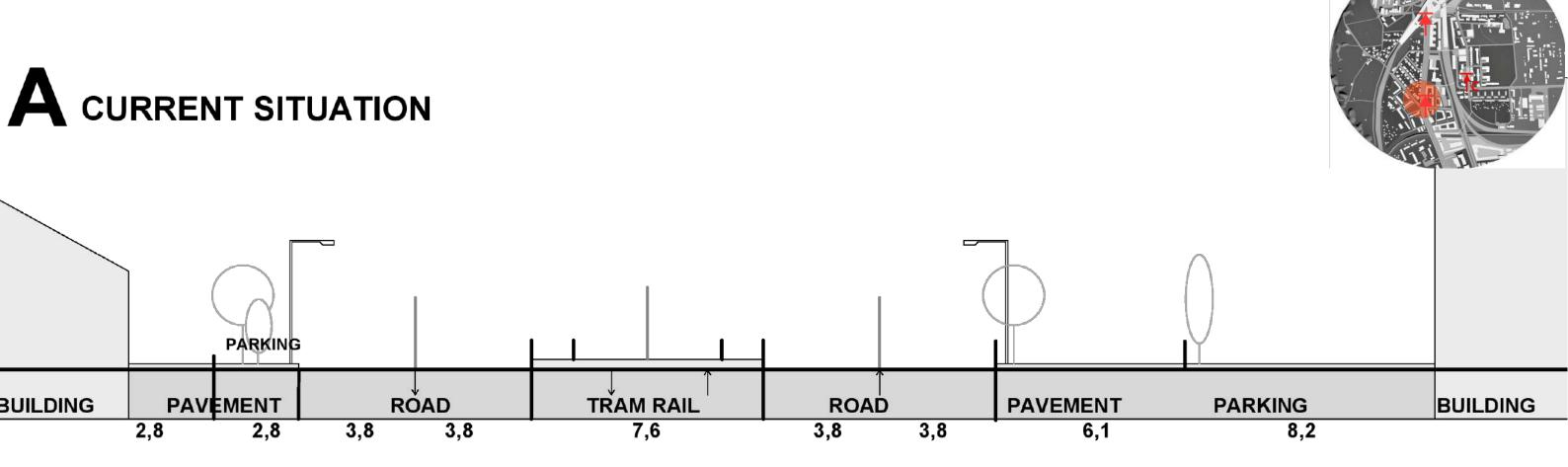


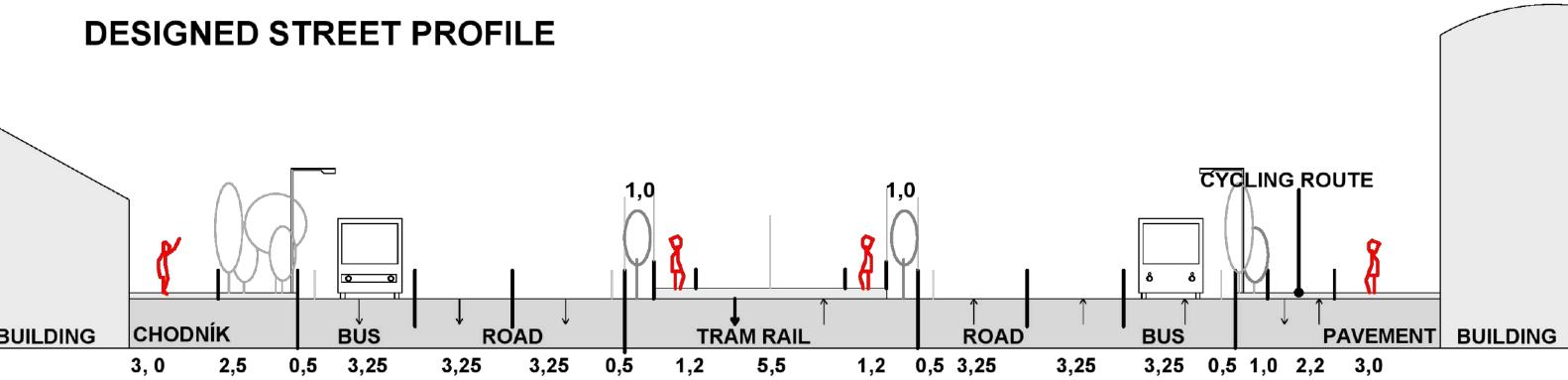






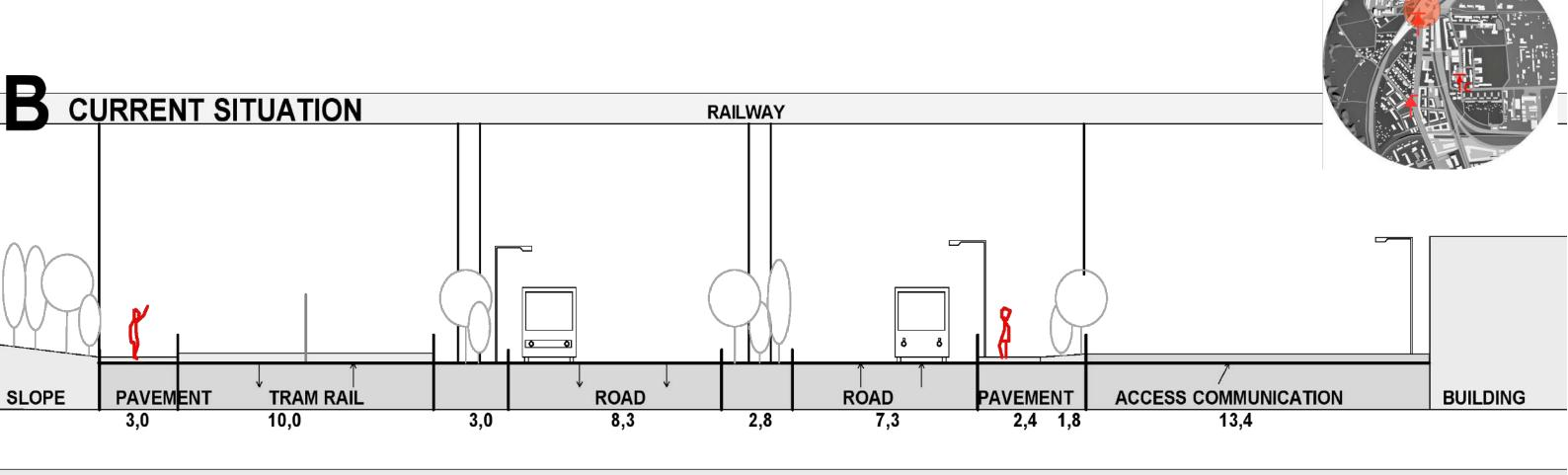
STREET PROFILES I. - RAČIANSKA STREET

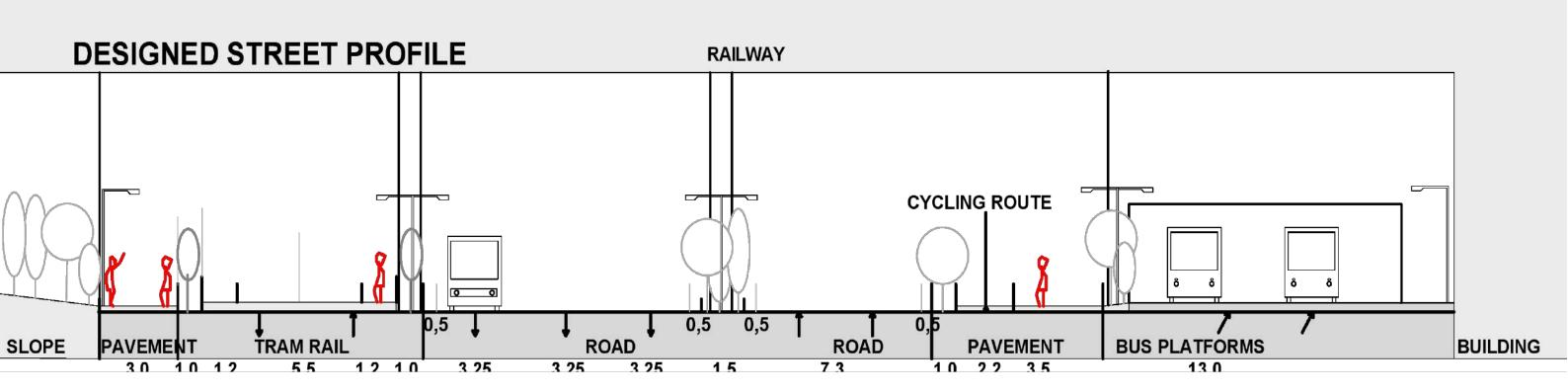




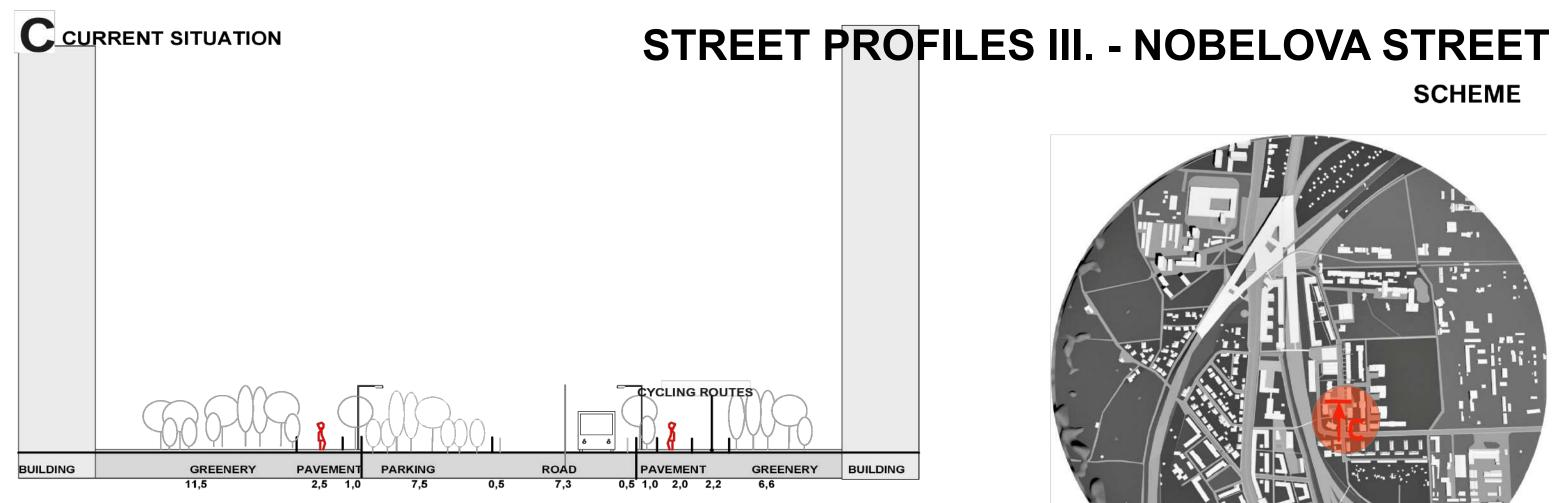


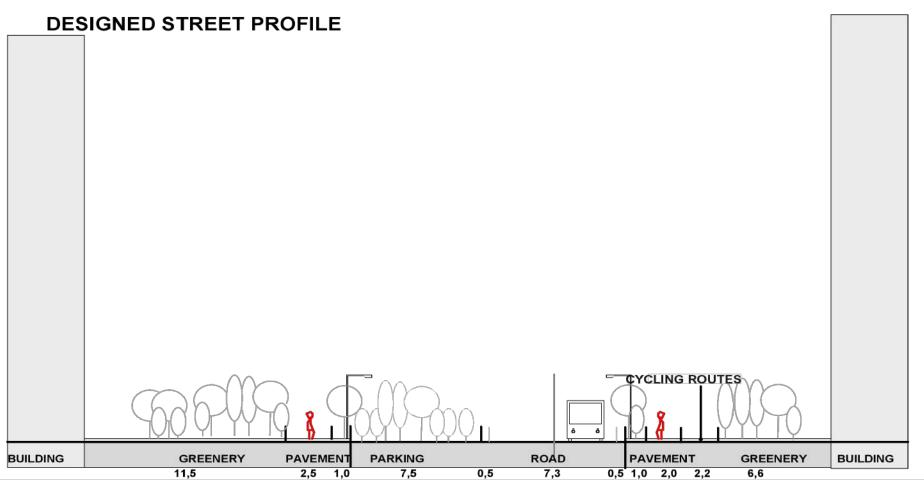
STREET PROFILES II. - RAČIANSKA STREET













DESCRIPTION


SCHEME

IMPROVING THE QUALITY OF STREET AREAS IN THE NOBELOVA RESIDENTIAL ZONE IS PROVIDED BY **SMALLER INTERVENTIONS THAT IS**


REVITALIZATION OF EXISTING GREENERY SUPPORT FOR NEW PLANTING - ADDITION OF EXISTING GREEN - SUMMER OAK/QUERCUR ROBUR/ BLACK POPLAR/POPULUS NIGRA, POPULUS NIGRA /ITALICA

PLACEMENT OF DIVIDING GREEN IN CONTACT OF PAVEMENT AND MOTORIZED COMMUNICATION **CREATION OF A TWO - SIDED CYCLING ROUTE**




















2021



